

ALTERNATIVE HIKING ROUTES DUE TO CONSTRUCTION

SUMMER 2023

DEAR GUESTS,

The summer of 2023 will be marked by the construction of the new Komperdellbahn cable car. With completion scheduled for December, all construction works will be necessary during the summer months, which means that the "old" Komperdellbahn cable car will no longer be in operation.

In order to offer you a relaxing holiday in spite of the building works, we have summarised the most important hiking tips in this guide. For each destination, both the direct and alternative route options are listed.

OPERATING TIMES

In addition to the Alpkopfbahn and the Sunliner cable cars, the Königsleithe chairlift will be available as an alternative means of ascent (no descent possible!). Additionally, the operating times of the other cable cars have been partially extended:

A	В	C	D	U
ALPKOPF- BAHN	SUNLINER	KÖNIGS- LEITHEBAHN	LAZIDBAHN	UNDER- GROUND
17.06 07.07. 8:15 am - 5:15 pm	17.06 22.10. 08:30 am - 5:00 pm	24.06. - 15.10. 9:00 am - 4:30 pm	24.06 15.10. 8:30 am - 4:30 pm	17.06 07.07. 7:45 am - 5:30 pm
08.07 19.08. 8:15 am - 6:00 pm	1			08.07 19.08. 7:45 am - 6:15 pm
20.08. - 22.10. 8:15 am - 5:15 pm				20.08 22.10. 7:45 am - 5:30 pm

INFORMATION

For the descent with the Alpkopfbahn cable car, ${\bf A}$ we generally recommend that you board at the mid station.

At the top station, there may be longer waiting times due to fully occupied gondolas.

All listed hiking trails are pram-friendly

The Alpine road from Komperdell to Serfaus is closed to hikers and bikers due to construction traffic!

Alternatively, the Holzkugelweg 2, Six Senses 4 or Wiesenweg 10 trails are open.

Bikes are transported by cable cars (exempt the Königsleithebahn chairlift).

Please note that only ascents are possible with the Königsleithebahn chairlift (no descents possible). Attention: no bike transport possible!

The hiking bus to and from Serfaus will offer additional service journeys.

THAT'S HOW YOU GET TO THE MOUNTAIN:

Hög Adventure Park, Seealm Hög Restaurant, Schneisenfeger Family Coaster:

Alpkopfbahn mid station A

Alternative:

Sunliner top station

- hike via the Panorama-Genussweg trail

, connecting trails

and

; hiking time approx. 1 h 15 min

Murmliwasser:

Alpkopfbahn top station A - trail 3 - hiking time approx. 15 min

Alternatives

- Sunliner top station B hike via Panorama-Genussweg 1, Hiking time approx. 1 h
- Sunliner top station - hike via the Köngsleitheweg trail to the Königsleithebahn chairlift - ascent with Königsleithebahn - hike via Quellenweg trail - total hiking time approx. 1 h 20 min

Murmliweg trail:

Alpkopfbahn top station • - hike via trail • and trail •; hiking time approx. 20 min

Alternatives:

- Alpkopfbahn mid station A hike via the connecting trail towards Komperdell; hiking time approx. 20 min
- Sunliner top station ⁸ hike via the Panorama-Genussweg trail ¹
 Hiking time approx. 1 h

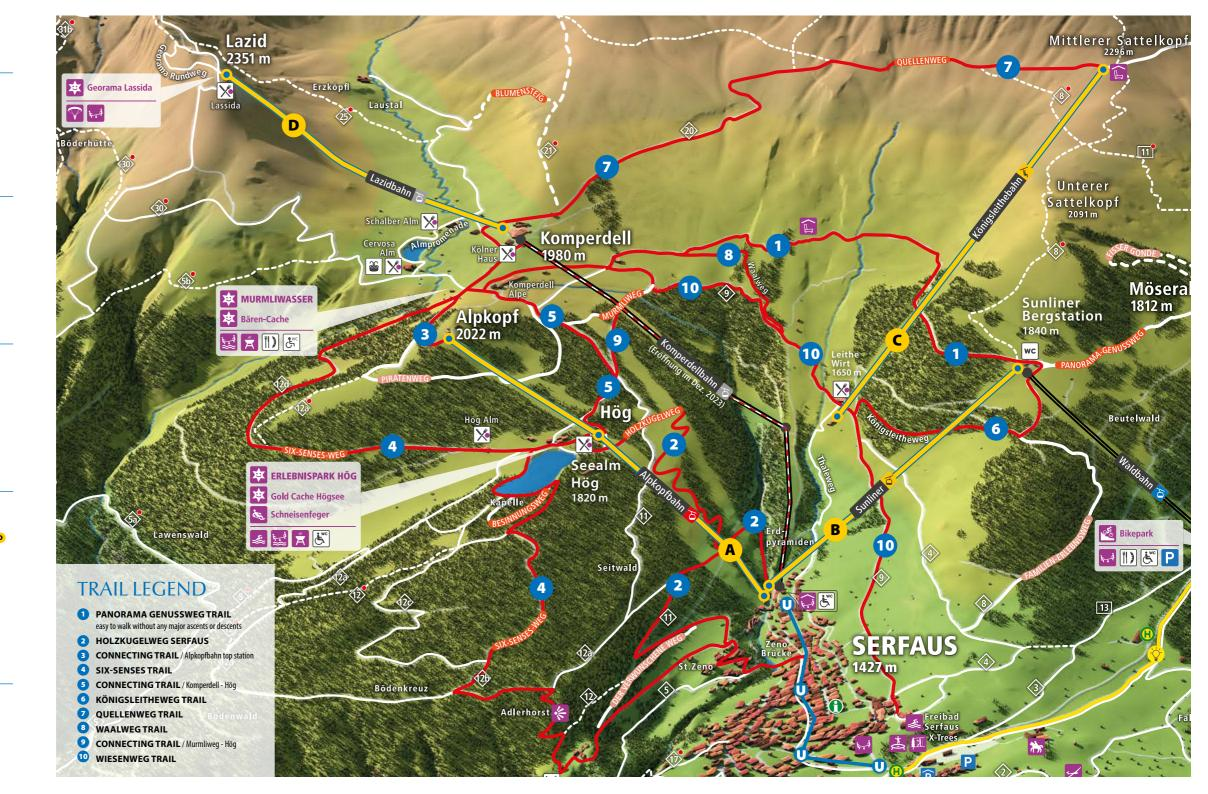
Lazid, Lassida Restaurant:

Alpkopfbahn top station A - hike via trail to the Lazidbahn bottom station ; hiking time approx. 20 min - Lazidbahn cable car

Alternatives:

- Sunliner 8 hike via the Panorama Genussweg trail 1 to the Lazidbahn bottom station 0; hiking time approx. 1 h 15 min ascent with Lazidbahn cable car 0
- Sunliner top station ^B hike via the Köngsleitheweg trail ⁶ to the Königsleithebahn chairlift ^C ascent with Königsleithebahn ^C hike via Quellenweg trail ⁹ − Lazidbahn cable car ⁹ total hiking time approx. 1 h 45 min.





RETURNING TO SERFAUS:

From the Hög Adventure Park, Seealm Hög Restaurant, Schneisenfeger Family Coaster:

Descent with the Alpkopfbahn cable car A from the mid station

Alternatives:

- Hike along the new Holzkugelweg trail hiking time approx. 50 min
- Hike along the Six Senses trail 4 hiking time approx. 1 h 30 min

From Murmliwasser:

Hike via connecting trail 5 to the Alpkopfbahn cable car mid station A
 hiking time approx. 25 min

Alternatives:

- Hike via the Six Senses trail of to the Alpkopfbahn cable car mid station hiking time approx. 50 min
- Hike via the Wiesenweg trail 0 to Leithe Wirt Restaurant and to Serfaus,
 Hiking time approx. 1 h 25 min

From the Murmliweg:

 Hike via the connecting trails 3 and 9 to the Alpkopfbahn cable car mid station A hiking time approx. 15 min

Alternative:

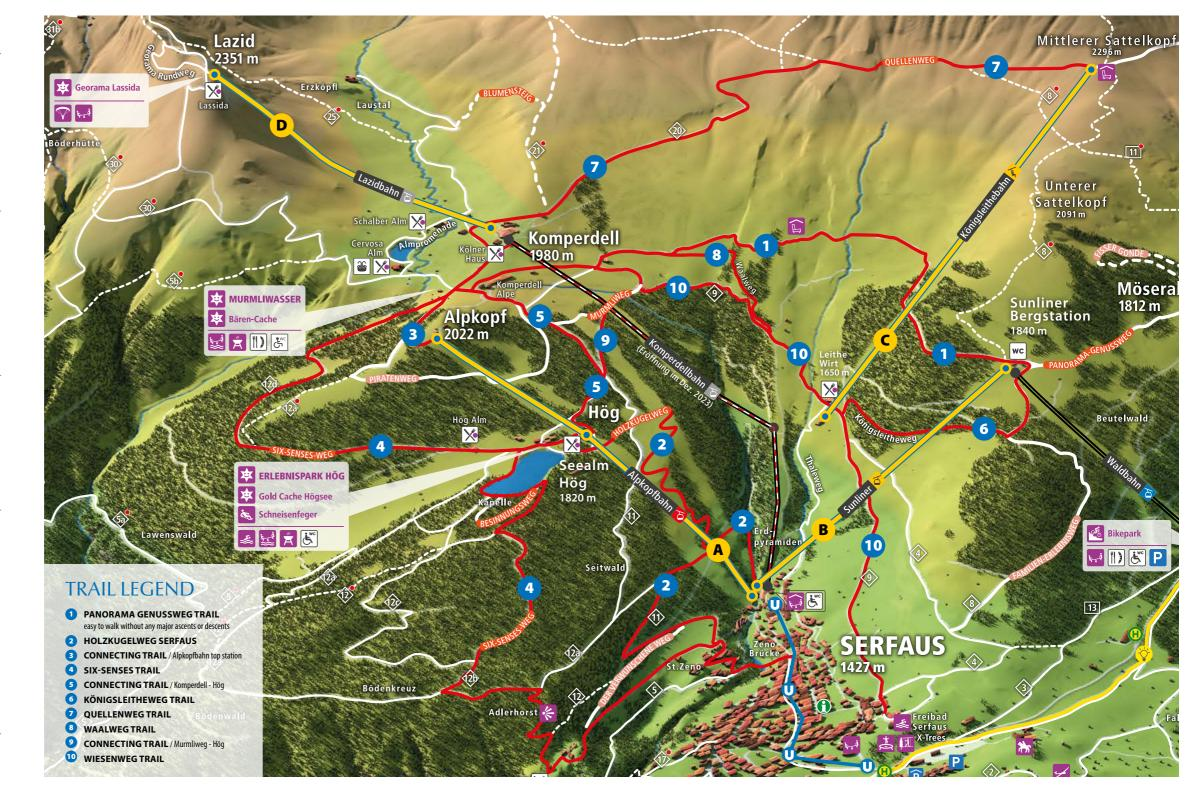
Hike via the Wiesenweg trail to Leithe Wirt Restaurant and to Serfaus;
 hiking time approx. 1 h 20 min

From Lazid, Lassida Restaurant:

Lazidbahn cable car , hike via connecting trail to the Alpkopfbahn mid station hiking time approx. 30 min

Alternatives:

- Lazidbahn cable car , hike via the Six Senses trail to the Alpkopfbahn mid station hiking time approx. 50 min
- Lazidbahn cable car , hike via the Waalweg trail and Wiesenweg trail to the Leithe Wirt Restaurant and to Serfaus, hiking time approx. 1 h 45 min
- Lazidbahn cable car ¹⁰, hike via Panorama Genussweg trail ¹⁰
 to the Sunliner top station ¹⁸, hiking time approx. 1 h



THE NEW 10-PASSENGER KOMPERDELL CABLE CAR – OPENING WINTER 2023/24

Seilbahn Komperdell GmbH will invest over 50 million euros in the new Komperdellbahn cable car, which will provide a new level of passenger comfort up the Komperdell from December 2023!

Construction works on the new "Komperdellbahn" cable car has been underway since the spring of 2022, and the new cable car is scheduled to go into operation at the beginning of the 2023/24 winter season! Unlike the current course, in future the route will lead up to the Komperdell along the Mittelabfahrt slope via the new mid station.

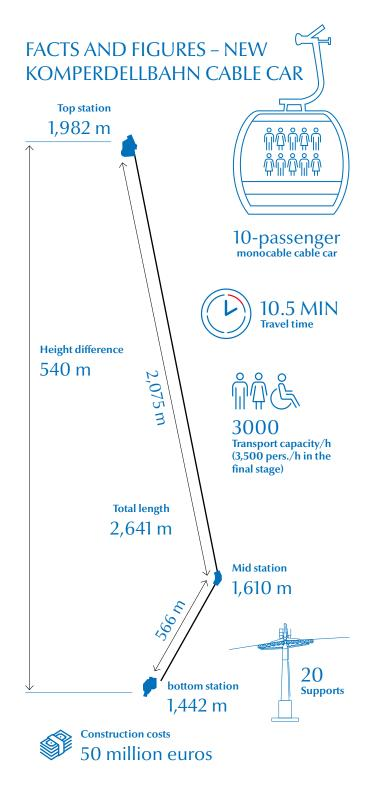
The 10-seater gondolas have a transport capacity of 3,000 passengers per hour and impress with their modern designs and spacious interiors. In order to make it easy for children to get on and off, the lift travels very slowly in the stations; these areas are of course suitable for prams and are barrier-free.

The new bottom station will be built a little further north into the slope; thus making the entire bottom station area much more spacious and expansive.

The top station will be integrated into the existing building on the Komperdell.

The new mid station offers several advantages: Firstly, there will be less traffic in the Gampen area, as ski school groups will be able to ski comfortably down the Mittelabfahrt slope to the mid station. Secondly, the final, steeper section of the descent can be bypassed using a downhill run from the station to the valley. Via an additional (winter) hiking trail, the Leithe Wirt Restaurant is only a few minutes' walk from the station.







Seilbahn Komperdell GmbH Dorfbahnstraße 75 . A-6534 Serfaus Tel. +43/5476/6203 . info@skiserfaus.at













SERFAUS-FISS-LADIS.AT





